

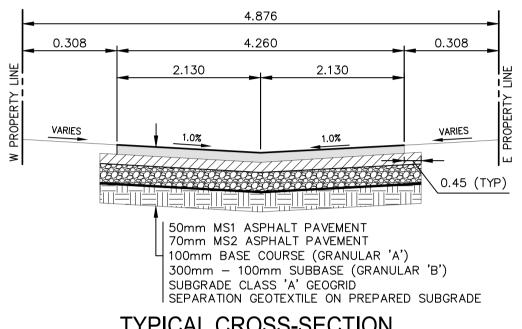
MILLED SURFACE

PAVEMENT REPAIR FABRIC

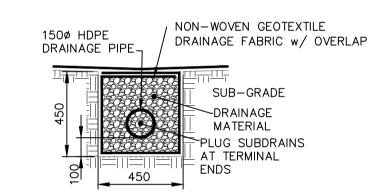
LEGEND-PLAN

ADMINISTRATOR.

- 1. ALL WORK AND MATERIALS TO BE IN ACCORDANCE WITH THE LATEST REVISION OF THE CITY OF WINNIPEG STANDARD CONSTRUCTION SPECIFICATIONS.
- 2. CONTRACTOR TO CONFIRM THE LOCATION OF ALL UTILITIES/SERVICES IN THE FIELD PRIOR TO CONSTRUCTION.
- 3. ALL ROADWAY DIMENSIONS SHOWN ARE TO EDGE OF PAVEMENT. 4. EXISTING ASPHALT TO BE PLANED AS SHOWN OR AS DIRECTED BY CONTRACT ADMINISTRATOR
- 5. 150mm PARTIAL CONCRETE SLAB PATCHES SHOWN ARE ONLY A REPRESENTATIVE
- APPROXIMATION OF THE TENDERED QUANTITIES.
- 6. EXISTING SIDEWALK TO BE RENEWED AS PER SD-228A AND AS DIRECTED BY CONTRACT ADMINISTRATOR.
- 7. RENEW EXISTING CURBS AS DIRECTED BY CONTRACT ADMINISTRATOR. 8. ALL PRIVATE WALKWAYS TO BE ADJUSTED TO NEW SIDEWALK OR TOP OF CURB ELEVATION, AS DIRECTED BY THE CONTRACT ADMINISTRATOR.
- 9. PAVEMENT REPAIR FABRIC TO BE INSTALLED AS DIRECTED BY CONTRACT ADMINISTRATOR. 10. MODIFIED BARRIER CURB TO BE CONSTRUCTED AT ALL RADII AS DIRECTED BY CONTRACT
- 11. CONTRACTORS TO TAKE PRECAUTIONARY STEPS TO PROTECT EXISTING TREES WITHIN THE LIMITS OF CONSTRUCTION FROM DAMAGE FROM CONSTRUCTION ACTIVITIES AS OUTLINED IN
- THE SPECIFICATIONS. 12. LAMP STANDARDS, HYDRO POLES, AND ANCHORS THAT REQUIRE TEMPORARY SUPPORT, REMOVAL OR REPLACEMENT, TO BE DONE SO AT THE EXPENSE OF THE CONTRACTOR AS
- NECESSARY.
- 13. ALL BOULEVARDS TO BE SODDED UNLESS OTHERWISE NOTED. 14. ADJUST ALL WATER VALVES, HYDRANTS, MANHOLES, AND CATCH BASINS IN WORK AREA TO



#### TYPICAL CROSS-SECTION

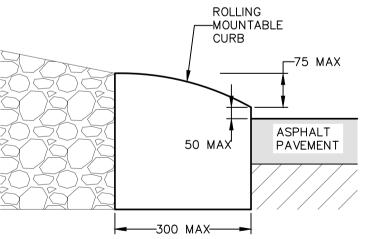


REFERENCE SPECIFICATIONS 1. SUB-GRADE, SUB-BASE AND BASE MATERIAL SHALL BE

SUPPLIED AND PLACED IN ACCORDANCE WITH CW-3110
2. INSTALLATION OF SUBDRAINS SHALL BE IN ACCORDANCE

3. DRAINAGE GEOTEXTILE FABRIC AND DRAINAGE PIPE SHALL CONFORM TO "APPROVED PRODUCTS FOR SURFACE WORKS"

### TYPICAL ALLEY SUBDRAIN DETAIL



TYPICAL MOUNTABLE LIP CURB DETAIL

#### **METRIC**

WHOLE NUMBERS INDICATE MILLIMETRES DECIMALIZED NUMBERS INDICATE METRES

## FOR TENDER PURPOSES ONLY

ENGINEERS GEOSCIENTISTS **MANITOBA** Certificate of Authorization WSP Canada Inc. No. 5750

# NOT FOR CONSTRUCTION

THE CITY OF WINNIPEG PUBLIC WORKS DEPARTMENT **ENGINEERING SERVICES DIVISION** 2025 LOCAL STREET ALLEY RENEWALS

03 12 TENDER NO. 227-2025

			<u> </u>	SOUTH/EAST GARAGE APPROACH				
·	WATER MAIN		8	VALVE	⊗	 EDGE OF SIDEWALK		L
	LAND DRAINAGE SEWER		3	CURB STOP	₹	 EDGE OF ASPHALT		U
	WASTE WATER SEWER		•*	HYDRO POLE & LIGHT STANDARD		 EDGE OF CONCRETE		
	HYDRO		<b>○ ○ / ● →</b>	LIGHT STANDARD OR TRAFFIC SIGNAL	<b>→</b> / <b>→</b>	MODIFIED BARRIER CURB		] 。
	GAS		$\stackrel{HP}{\bullet} \longrightarrow$	HYDRO POLE / ANCHOR		BARRIER CURB		
	COMMUNICATIONS		-0	FENCE		BARRIER CURB AND GUTTER		s
	SIGNALS			PROPERTY LINE		PAVING STONE		
0	MANHOLE	•	<del> </del>	IRON BAR		CONCRETE SIDEWALK		LOC
	CATCH BASIN/CATCH PIT		TH# PC#	TEST HOLE / PAVEMENT CORE		CONCRETE SLAB		AVA
Δ	CURB INLET	▼	(231.00)	ELEVATIONS	231.000	ASPHALT		LOC

CURB RAMP

DETECTABLE WARNING SURFACE TILE

LEGEND-PLAN

PROPOSED

EXISTING

UTILITIES ADJUSTED

HYDRANT

LEGEND-PLAN

**EXISTING** 

 $\Delta \square \bigcirc$ 

PROPOSED

**EXISTING** 

NORTH/WEST GARAGE APPROACH

LOCATIONS APPROVED **UNDERGROU** SIGNED BY: SUPV U/G STRUCTURES LOCATION OF UNDERGI AVAILABLE BUT NO GUA EXISTING UTILITIES ARE LOCATIONS ARE EXACT EXISTANCE AND EXACT MUST BE OBTAINED FRO BEFORE PROCEEDING

JND STRUCTURES	ELEV. 233.532			
	Н			
DATE	G			
	F			
ROUND STRUCTURES AS	Е			
N THE BEST INFORMATION ARANTEE IS GIVEN THAT ALL	D			
E SHOWN OR THAT THE GIVEN T CONFIRMATION OF	С	ISSUED FOR TEND		
T LOCATION OF ALL SERVICES	В	ISSUED FOR COW		
OW THE INDIVIDUAL OTHER LOS	Α	ISSUED FOR INTER		
	NO.	REVISIONS		

NOTE: CHAINAGES SHOWN ARE ALONG

© OF RIGHT-OF-WAY

G.B.M. TOH AT THE SOUTH-EAST CORNER OF BOSTON AVE. AND HUDSON ST. INTERSECTION ELEV. 233.532			<b>\\</b> \\\\\\\\\\\\\\\\\\\\\\\\\\\\\\\\\\		WSP Canada Inc. 1600 Buffalo Place Winnipeg, MB R3T 6B8 t. 204.477.6650		ENGINEER'S SEAL		
	H G							f. 204.474.2864 www.wsp.com	
	F				DESIGNED BY	A.B./E.M.	CHECKED BY	S.M.	
	E D				DRAWN BY	A.B./E.M.	APPROVED BY	S.M.	
	С	ISSUED FOR TENDER	2025/03/20	A.B.			ы		
	В	ISSUED FOR COW REVIEW	2025/03/19	A.B.	HOR. SCALE	1:250	RELEASED FOR CONSTRUCTION		CONSULTANT ACAD
	Α	ISSUED FOR INTERNAL REVIEW	2025/03/12	A.B.	VERTICAL	1:10	CONSTRUCTION		
	NO.	REVISIONS	DATE	BY	DATE JA	NUARY 2025	DATE		CA00434

CONSULTANT ACAD DWG. NO. CA0043424.6934-50

CLARENCE AVE./BOSTON AVE. SOUTH-NORTH **ALLEY** ALLEY RECONSTRUCTION STA. 0+92.52 TO STA. 1+74.58